BOROUGH OF ALBURTIS LEHIGH COUNTY, PENNSYLVANIA

Ordinance No. 303

(Duly Adopted December 8, 1993)

AN ORDINANCE VACATING THE FOLLOWING STREETS/ALLEYS IN THE BOROUGH OF ALBURTIS: PAPER ALLEY, BUTZ ALLEY, WEST FOURTH STREET, WIND ALLEY, AND THE PORTION OF ASH ALLEY BETWEEN ELM STREET AND TIN ALLEY.

WHEREAS, it appears that in the past Paper Alley, Butz Alley, West Fourth Street, Wind Alley, and the portion of Ash Alley between Elm Street and Tin Alley were previously laid out as streets of the Borough of Alburtis, and may even have been opened; and

WHEREAS, Section 1741 of the Borough Code, 53 PA. STAT. ANN. § 46741, grants the Borough the authority to vacate streets (including alleys), subject to certain procedural requirements; and

WHEREAS, Borough Council desires to vacate Paper Alley, Butz Alley, West Fourth Street, Wind Alley, and the portion of Ash Alley between Elm Street and Tin Alley, in accordance with Section 1741 of the Borough Code, 53 PA. STAT. ANN. § 46741; and

WHEREAS, no portion of any of such streets/alleys provides the sole means of access to any lot or tract of land, except for the lot which abuts Wind Alley and which is part of the first lot described in the deed recorded in the Office of the Recorder of Deeds of Lehigh County, Pennsylvania in Deed Book Volume 651, page 220, being that portion of the said first lot which was *not* conveyed by the deed recorded in the Office of the Recorder of

WHEREAS, the owners of the Landlocked Parcel have indicated their willingness to consent to the vacation of Wind Alley;

NOW, THEREFORE, be it ORDAINED and ENACTED by the Borough Council of the Borough of Alburtis, Lehigh County, Pennsylvania, as follows:

SECTION 1. The Borough of Alburtis hereby vacates and closes the following streets/alleys in the Borough of Alburtis, terminating all public rights in such streets, and removing all of such streets from the official street system of the Borough of Alburtis:

- "Paper Alley", as more fully described in the attached Exhibit A, which is incorporated herein by reference, and as delineated in the attached Exhibit B, which is also incorporated herein by reference;
- "Butz Alley", including the portion east of Chestnut Street, as more fully described in the attached Exhibit C, which is incorporated herein by reference, and the portion west of Chestnut Street, as more fully described in the attached Exhibit D, which is incorporated herein by reference, as delineated (both portions) in the attached Exhibit E, which is also incorporated herein by reference;
- 3. "West Fourth Street", as more fully described in the attached **Exhibit F**, which is incorporated herein by reference, and as delineated in the attached **Exhibit G**, which is also incorporated herein by reference.
- "Wind Alley", as more fully described in the attached Exhibit H, which is incorporated herein by reference, and as delineated in the attached Exhibit I, which is also incorporated herein by reference.
- 5. The portion of "Ash Alley" between Elm Street and Tin Alley, as more fully described in the attached **Exhibit J**, which is incorporated herein by reference, and as delineated in the attached **Exhibit K**, which is also incorporated herein by reference.

SECTION 2. Within ten (10) calendar days after the enactment of this Ordinance, the Borough Secretary shall give written notice of the enactment of this Ordinance by United States certified mail return receipt requested to the personal address of the owners of all property abutting on the portions of the streets/alleys vacated under Section 1 of this Ordinance. In the event any owners of property abutting on the portions of the streets/ alleys vacated under Section 1 of this Ordinance shall be posted on the premises of such property owners within ten (10) calendar days after the enactment of this Ordinance.

SECTION 3. Within ten (10) calendar days after the enactment of this Ordinance, the Borough Secretary shall publish a notice of the enactment of this Ordinance in the *East Penn Press*, a newspaper of general circulation in the Borough of Alburtis. The notice shall be directed by name to all of the owners of property abutting on the portions of the streets/alleys vacated under Section 1 of this Ordinance which appear on any recorded plan, and shall also be directed generally to all other owners of property which appear on any such recorded plan.

SECTION 4. This Ordinance shall be effective forty (40) calendar days after its enactment, unless the effective date is stayed by the petition of any interested party during such forty (40) day period. Such a stay shall continue until Borough Council shall have held a hearing on the petition and acted upon the same by motion, and for thirty (30) calendar days thereafter, or, in the case of further timely appeal to court, until the court shall have finally disposed on the matter.

<u>SECTION 5</u>.

(a) In General. Notwithstanding anything to the contrary in this Ordinance, subsection (4) of Section 1 (relating to the vacation of Wind Alley) shall not become

- 3 -

effective unless all record owners of the Wind Alley Landlocked Property file a written consent to the vacation of Wind Alley with the Secretary of Borough, in a form satisfactory to the Borough Solicitor, within forty (40) calendar days after the enactment of this Ordinance. The Borough Secretary shall file such a consent in the Ordinance Book as an attachment to this Ordinance.

(b) Wind Alley Landlocked Property. For purposes of subsection (a), the "Wind Alley Landlocked Property" is the lot which abuts Wind Alley and which is part of the first lot described in the deed recorded in the Office of the Recorder of Deeds of Lehigh County, Pennsylvania in Deed Book Volume 651, page 220, being that portion of the said first lot which was *not* conveyed by the deed recorded in the Office of the Recorder of the Recorder of Deeds of Lehigh County, Pennsylvania in Deed Book Volume 1007, page 97, but rather retained by the grantor of that later deed.

DULY ORDAINED and ENACTED by the Borough Council of the Borough of Alburtis, this 8th day of December, 1993, in lawful session duly assembled.

BOROUGH COUNCIL BOROUGH OF ALBURTIS

Carlton R. Raines, President

Attest:

Louise Staub, Secretary

AND NOW, this 8th day of December, 1993, the above Ordinance is hereby APPROVED.

Ronald J. DeIaco, Mayor

Martin, Bradbury & Griffith, Inc. CONSULTING ENGINEERS - PLANNERS - LAND SURVEYORS 1201 WASHINGTON STREET - ALLENTOWN, PENNSYLVANIA 18102 PHONE (215) 437-6300 FAX (215) 437-1320

> Ref: 0043-004 E121-002 10/15/93

DESCRIPTION OF PAPER ALLEY

ALL THAT CERTAIN 20-foot wide street, known as Paper Alley, located in the Borough of Alburtis, Lehigh County and Commonwealth of Pennsylvania, as shown on a plan of Paper Alley prepared by Martin, Bradbury & Griffith, Inc., with a plan number of 0043-004 and a sheet number of V-1, being described as follows, to wit:

BEGINNING at a corner, said corner being the intersection of the easterly property line of Paper Alley (20 feet wide) with the northerly property line of Butz Alley (20 feet wide);

THENCE, along the northerly property line of Butz Alley, South 67° 15' 00" West, 20.00 feet to a corner;

thence, along the westerly property line of Paper Alley, North 22° 45' 00" West, 197.46 feet to a corner;

thence, along the southerly property line of West Stone Alley (16 feet wide), South 82° 34' 00" East, 20.72 feet to a corner;

thence, along the easterly property line of Paper Alley, South 22° 45' 00" East, 191.73 feet to the place of BEGINNING.

CONTAINING: 3,889 Square Feet

Exhibit A

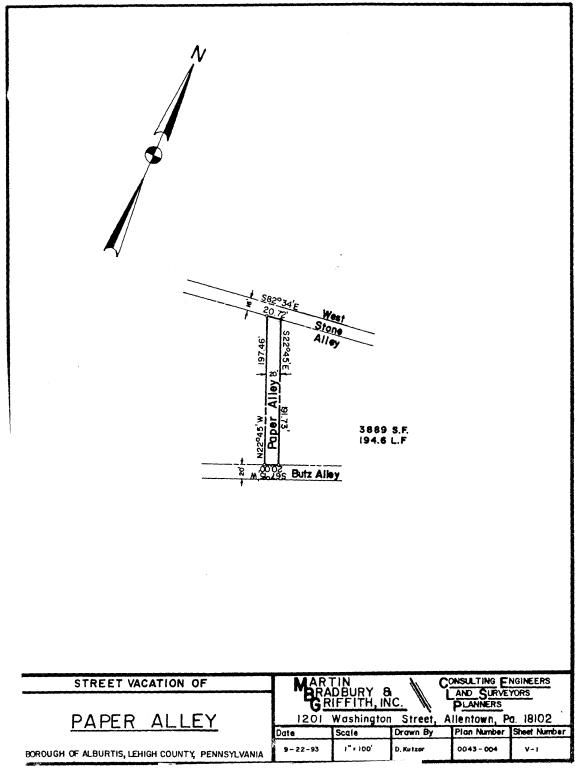


Exhibit B

CONSULTING ENGINEE: S - PLANNERS - LAND SURVEYORS 1201 WASHINGTON STREET - ALLENTOWN, PENNSYLVANIA 18102 PHCINE (215) 437-6300 FA:: (215) 437-1320

> Ref: 0043-004 E121-003 10/15/93

DESCRIPTION OF BUTZ ALLEY EAST OF CHESTNUT STREET

ALL THAT CERTAIN 20-foot wide street, known as Butz Alley, located east of Chestnut Street in the Borough of Alburtis, Lehigh County and Commonwealth of Pennsylvania, as shown on a plan of Butz Alley prepared by Martin, Bradbury & Griffith, Inc. with a plan number of 0043-004 and a sheet number of V-2, being described as follows, to wit:

BEGINNING at a corner, said corner being the intersection of the southerly property line of Butz Alley (20 feet wide) with the easterly property line of Chestnut Street (43 feet wide);

THENCE, along the easterly property line of Chestnut Street, North 22° 45' 00" West, 20.00 feet to a corner;

thence, along the northerly property line of Butz Alley, North 67° 15' 00' East, 390.50 feet to a corner;

thence, along the westerly property line of Ore Alley (16 feet wide), South 22° 45' 00" East, 20.00 feet to a corner;

thence, along the southerly property line of Butz Alley, South 67° 15' 00" West, 390.50 feet to the place of BEGINNING.

CONTAINING: 7,810 Square Feet

CONSULTING ENGINEERS - PLANNERS - LAND SURVEYORS 1201 WASHINGTON STREET - ALLENTOWN, PENNSYLVANIA 18102 PHONE (215) 437-6300 FAX (215) 437-1320

> Ref: 0043-004 E121-004 10/18/93

DESCRIPTION OF BUTZ ALLEY WEST OF CHESTNUT STREET

ALL THAT CERTAIN 20-foot wide street, known as Butz Alley, located west of Chestnut Street in the Borough of Alburtis, Lehigh County and Commonwealth of Pennsylvania, as shown on a plan of Butz Alley prepared by Martin, Bradbury & Griffith, Inc., with a plan number of 0043-004 and a sheet number of V-2, being described as follows, to wit:

BEGINNING at a corner, said corner being the intersection of the northerly property line of Butz Alley (20 feet wide) with the westerly property line of Chestnut Street (43 feet wide);

THENCE, along the westerly property line of Chestnut Street, South 22° 45' 00" East, 20.00 feet to a corner;

thence, along the southerly property line of Butz Alley, South 67° 15' 00" West, 245.50 feet to a corner;

thence, along the easterly property line of Walnut Street (39 feet wide), North 22° 45' 00" West, 20.00 feet to a corner;

thence, along the northerly property line of Butz Alley, North 67° 15' 00" East, 245.50 feet to the place of BEGINNING.

CONTAINING: 4,910 Square Feet

Exhibit D

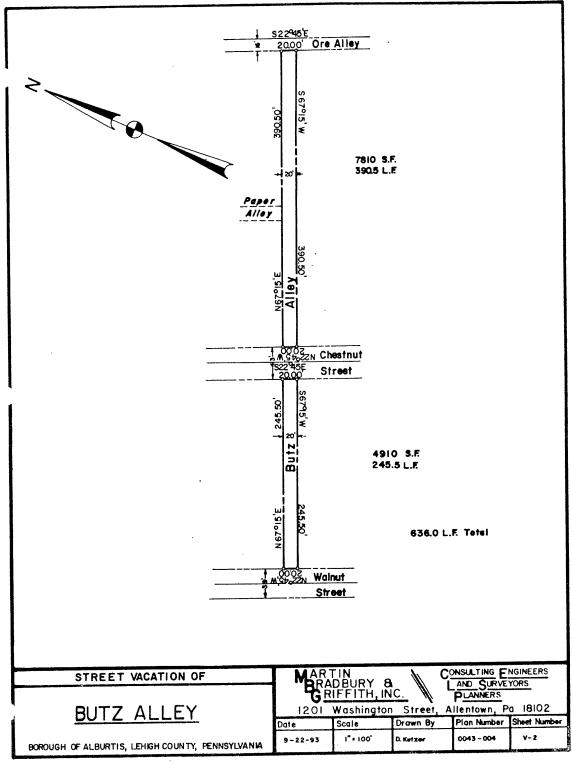


Exhibit E

CONSULTING ENGINEERS - PLANNERS - LAND SURVEYORS 1201 WASHINGTON STREET - ALLENTOWN, PENNSYLVANIA 18102 PHONE (215) 437-6300 FAX (215) 437-1320

> Ref: 0043-004 E121-005 10/18/93

DESCRIPTION OF WEST FOURTH STREET

ALL THAT CERTAIN 50-foot wide street, known as West Fourth Street, located in the Borough of Alburtis, Lehigh County and Commonwealth of Pennsylvania, as shown on a plan of West Fourth Street prepared by Martin, Bradbury & Griffith, Inc., with a plan number of 0043-004 and a sheet number of V-3, being described as follows, to wit:

BEGINNING at a corner, said corner being South 19° 50' 30" East, 20.00 feet from the intersection of the southerly property line (extended) of West Fourth Street (50 feet wide) with the easterly property line of Chestnut Circle East (50 feet wide);

THENCE, along the easterly property line of Chestnut Circle East, North 19° 50' 30" West, 90.00 feet to a corner;

thence, along the northerly property line of West Fourth Street, the two following courses and distances:

> (1.) along a curve to the left, having a radius of 20.00 feet, an arc distance of 31.42 feet, and a chord which bears South 64° 50' 30" East, for a distance of 28.28 feet to a corner;

(2.) North 70° 09' 30" East, 105.00 feet to a corner;

thence, crossing West Fourth Street, South 19° 50' 30" East, 50.00 feet to a corner;

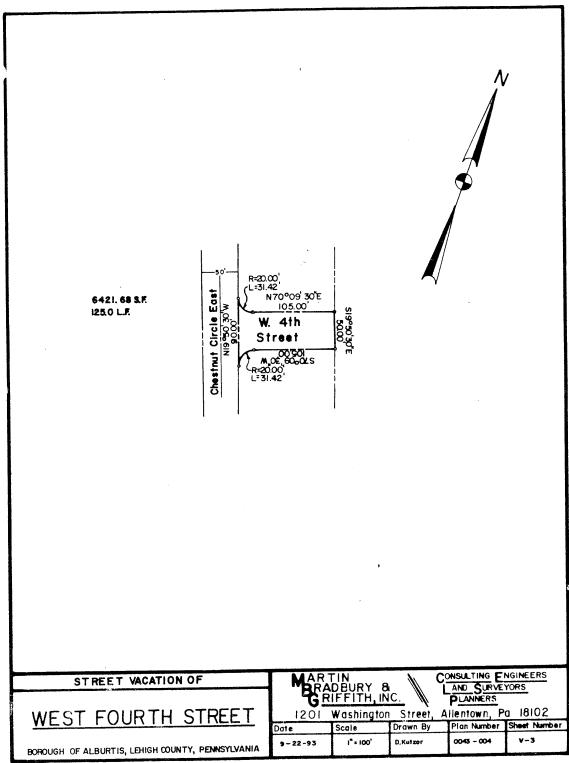
thence, along the southerly property line of West Fourth Street, the two following courses and distances:

(1.) South 70° 09' 30" West, 105.00 feet to a corner;

(2.) along a curve to the left, having a radius of 20.00 feet, an arc distance of 31.42 feet, and a chord which bears South 25° 09' 30" West, for a distance of 28.28 feet to the place of BEGINNING.

CONTAINING: 6,421.68 Square Feet

Exhibit F





CONSULTING ENGINEERS - PLANNERS - LAND SURVEYORS 1201 WASHINGTON STREET - ALLENTOWN, PENNSYLVANIA 18102 PHONE (215) 437-6300 FAX (215) 437-1320

> Ref: 0043-004 E121-006 10/18/93

DESCRIPTION OF WIND ALLEY

ALL THAT CERTAIN 16-foot wide street, known as Wind Alley, located in the Borough of Alburtis, Lehigh County and Commonwealth of Pennsylvania, as shown on a plan of Wind Alley prepared by Martin, Bradbury & Griffith, Inc., with a plan number of 0043-004 and a sheet number of V-4, being described as follows, to wit:

BEGINNING at a corner, said corner being the intersection of the westerly property line of Wind Alley (16 feet wide) with the southerly property line of Church Street (33 feet wide);

THENCE, along the southerly property line of Church Street, North 77° 39' 00" East, 17.97 feet to a corner;

thence, along the easterly property line of Wind Alley, South 39° 30' 00" East, 862.85 feet to a corner;

thence, along the northerly property line of Thomas Street (46 feet wide), South 51° 02' 00" West, 16.01 feet to a corner;

thence, along the westerly property line of Wind Alley, North 39° 30' 00" West, 870.94 feet to the place of BEGINNING.

CONTAINING: 13,870 Square Feet

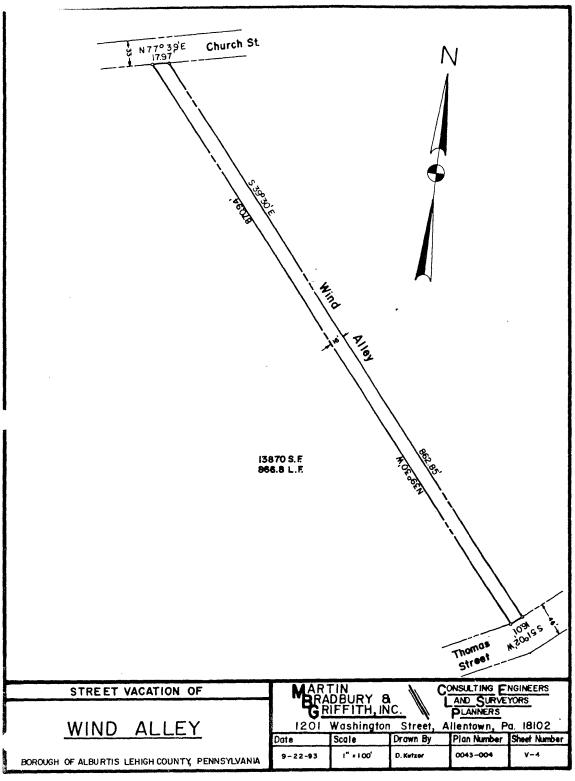


Exhibit I

CONSULTING ENGINEERS - PLANNERS - LAND SURVEYORS 1201 WASHINGTON STREET - ALLENTOWN, PENNSYLVANIA 18102 PHONE (215) 437-6300 FAX (215) 437-1320

> Ref: 0043-004 E121-007 10/18/93

DESCRIPTION OF A PORTION OF ASH ALLEY

ALL THAT CERTAIN 16-foot wide portion of a street known as Ash Alley, located in the Borough of Alburtis, Lehigh County and Commonwealth of Pennsylvania, as shown on a plan of a portion of Ash Alley prepared by Martin, Bradbury & Griffith, Inc., with a plan number of 0043-004 and a sheet number of V-5, being described as follows, to wit:

BEGINNING at a corner, said corner being the intersection of the southerly property line of Ash Alley (16 feet wide) with the easterly property line of Elm Street (32 feet wide);

THENCE, along the easterly property line of Elm Street, North 20° 00' 00" West, 16.42 feet to a corner;

thence, along the northerly property line of Ash Alley, North 83° 00' 00" East, 186.00 feet to a corner;

thence, along the westerly property line of Tin Alley (12.5 feet wide), South 20° 00' 00" East, 16.42 feet to a corner;

thence, along the southerly property line of Ash Alley, South 83° 00' 00" West, 186.00 feet to the place of BEGINNING.

CONTAINING: 2,976 Square Feet

Exhibit J

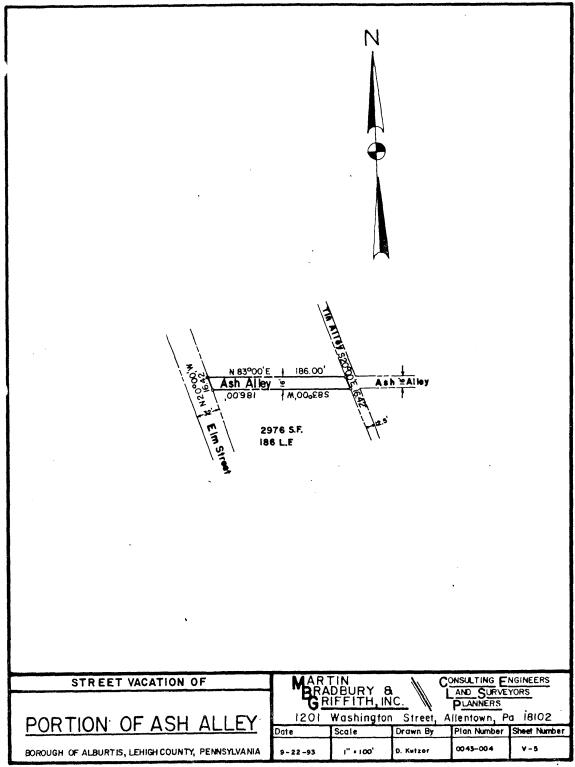


Exhibit K